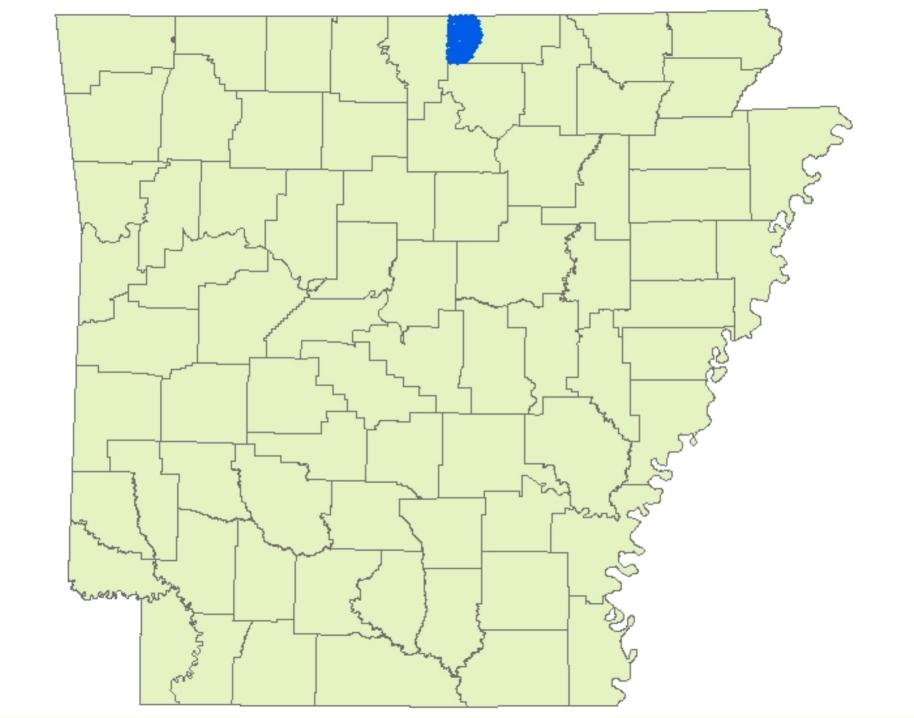
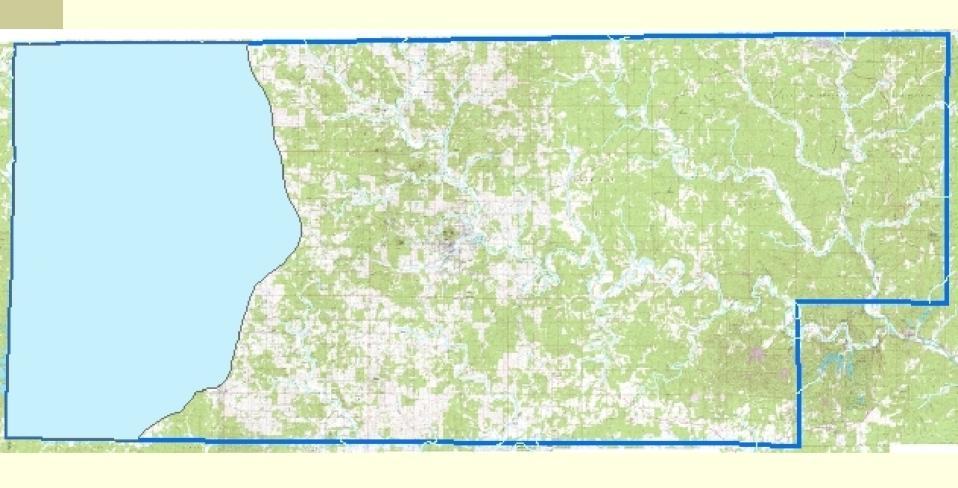
Lower Norfork Dam Watershed Project (06-200)

Fulton County Conservation District Arkansas Natural Resource Commission U S Environmental Protection Agency





Priorities for Planning

- Farms that are within or partially within a wellhead protection area.
- All farms with riparian access along blue line streams as indicated on the 7.5 minute USGS quadrangle maps.
- All farms that lie within 1 Mile of a blue line stream.

Getting the word out

- Word of mouth
- Newsletter
- Grass Conference
- Equipment Rentals
- Newspaper
- Television
- Insurance
- Field days
- Viola Cafe

Lower Norfork Dam Project

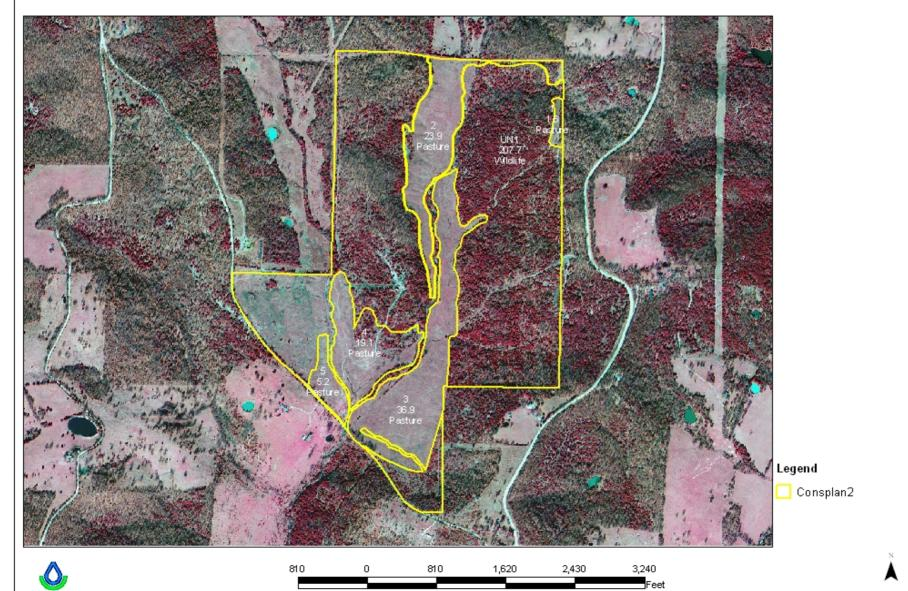
Customer(s): GERALD NORFORK

District: FULTON COUNTY CONSERVATION DISTRICT

Approximate Acres: 294.4

Field Office: SALEM SERVICE CENTER

State and County: AR, FULTON



Lower Norfork Dam Project

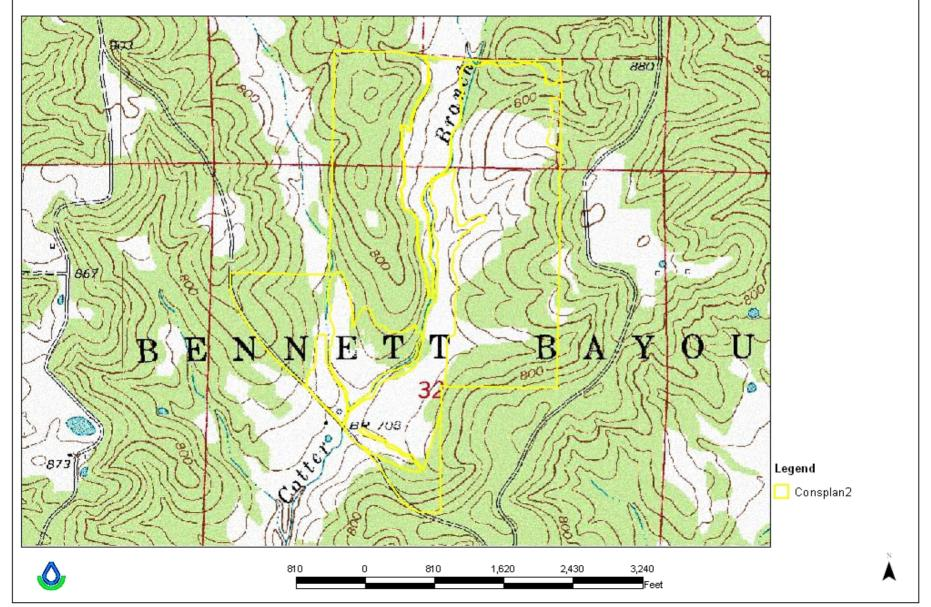
Customer(s): GERALD NORFORK

District: FULTON COUNTY CONSERVATION DISTRICT

Approximate Acres: 294.4

Field Office: SALEM SERVICE CENTER

State and County: AR, FULTON



Lower Norfork Dam Project

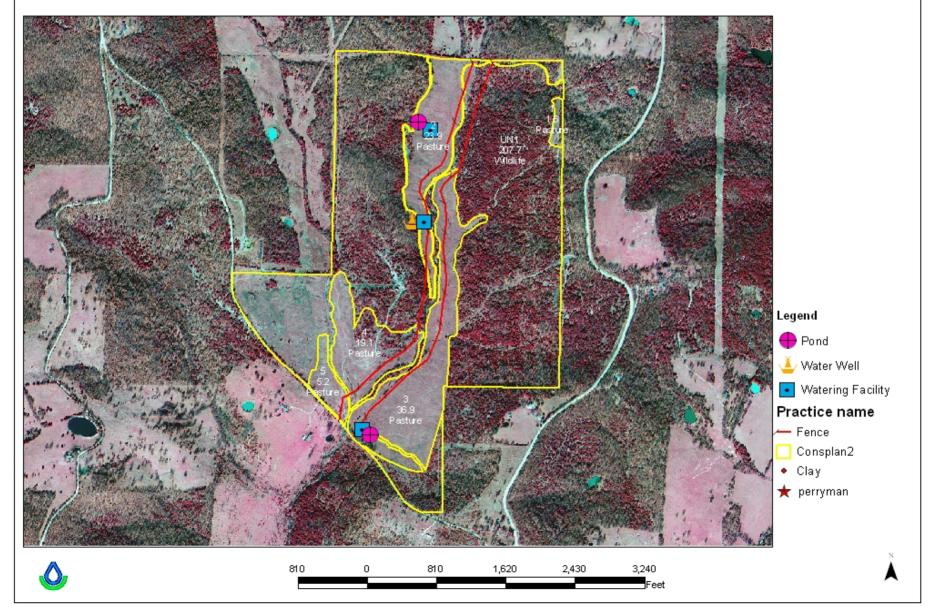
Customer(s): GERALD NORFORK

District: FULTON COUNTY CONSERVATION DISTRICT

Approximate Acres: 294.4


Field Office: SALEM SERVICE CENTER

State and County: AR, FULTON











Conservation Planning

- 168 Farm Plans on 45,287 acres
- 83 Contracts for \$275,000.00
- \$204,225 paid to farmers as of 7/1/2008
- 55,899 ft of streams with livestock excluded

BMP's Installed

Pasture and Hayland Planting (512)	693 acres
■ Fence (382)	190,457 ft
Watering Facilities (614)	33 ea
Heavy Use Area Protection (561)	13 ac
■ Brush Management (314)	1510 ac
Spring Development (574)	1 ea
■ Pond (378)	3 ea
Brush Management (NC) (314)	3407 ac
Prescribed Grazing (NC) (528)	843 ac
Nutrient Management (NC) (590)	4520 ac
Water Well (642)	3 ea