Comprehensive Watershed Modeling for 12digit HUC Priority Watersheds – Phase II

PRESENTED BY: NARESH PAI

PI: Dharmendra Saraswat Collaborator: Mike Daniels

ANRC 2012 NPS Project Review Meeting, Sept. 27





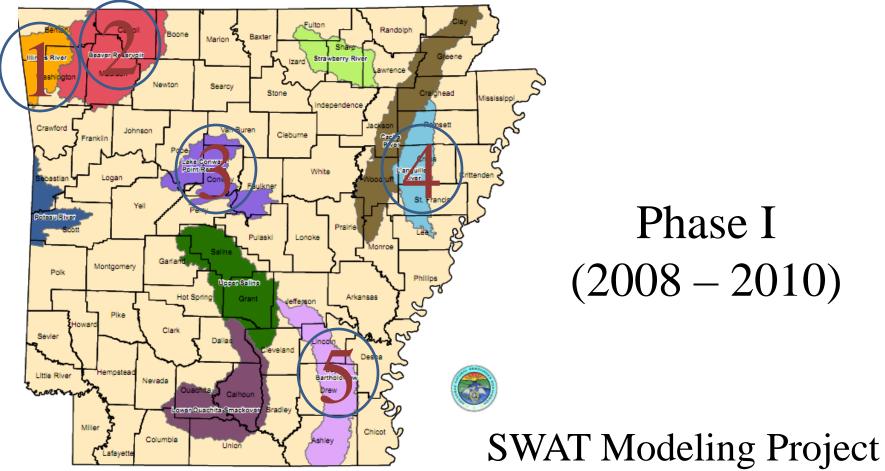
Project Objective

Prioritize 12-digit HUCs using SWAT model output

ANRC 2012 NPS Project Review Meeting, Sept. 27



BACKGROUND

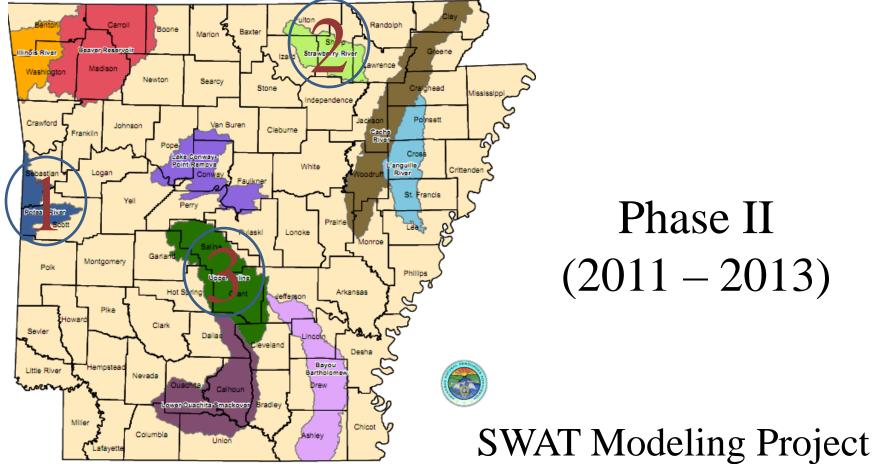


12-digit HUC Prioritization

ANRC 2012 NPS Project Review Meeting, Sept. 27



BACKGROUND



12-digit HUC Prioritization


ANRC 2012 NPS Project Review Meeting, Sept. 27



SWAT MODEL NEW FEATURE

Soil & Water SWAT

SWAT2009: Integrates land-use changes during simulation

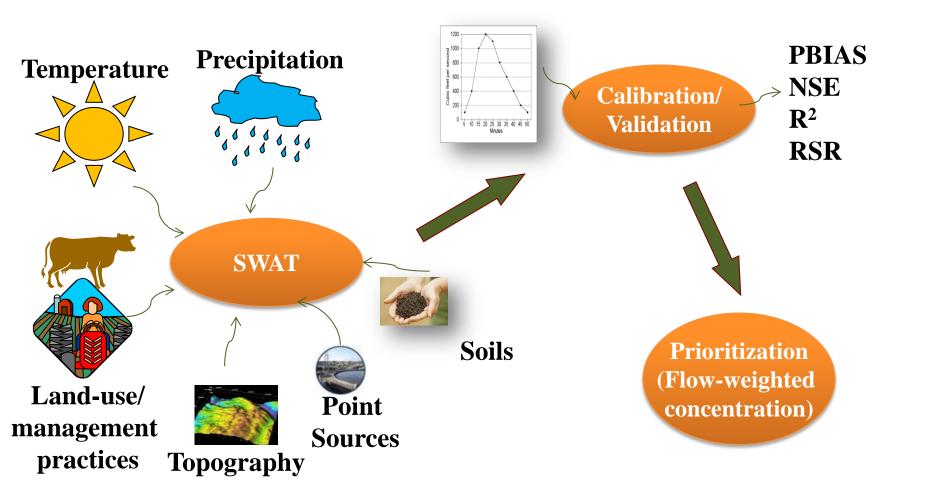


TENSION

University of Arkansas System

ANRC 2012 NPS Project Review Meeting, Sept. 27

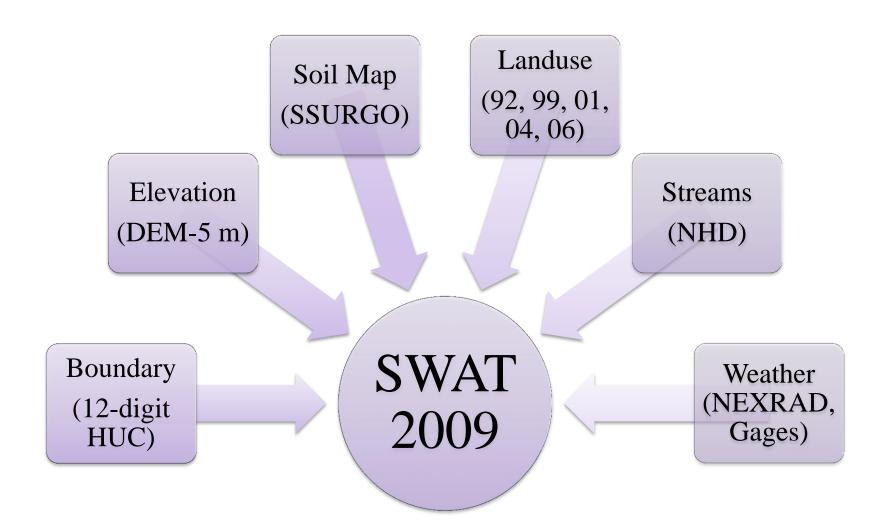
OVERALL PROJECT APPROACH



ANRC 2012 NPS Project Review Meeting, Sept. 27



SWAT MODEL SETUP: SPATIAL DATA



DIVISION OF AGRICULTURE

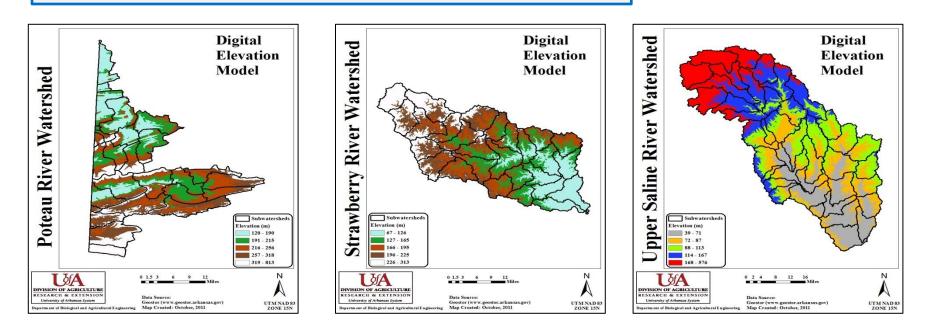
RESEARCH & EXTENSION University of Arkansas System ANRC 2012 NPS Project Review Meeting, Sept. 27

Elevation:

- ✓ Download DEM from Geostor
- ✓ Clip to watershed boundary

DIVISION OF AGRICULTURE

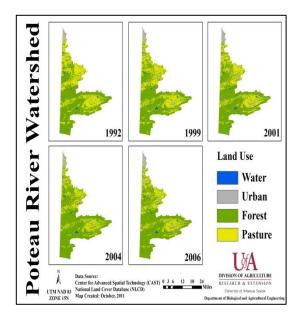
RESEARCH & EXTENSION University of Arkansas System

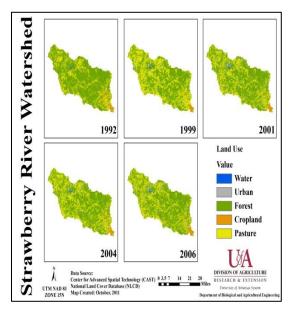


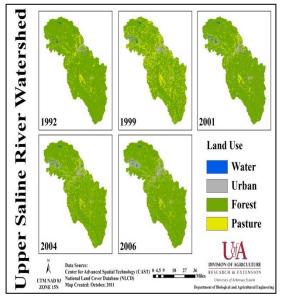
ANRC 2012 NPS Project Review Meeting, Sept. 27

Land-use:

- ✓ LULC: 1992, 1999, 2001, 2004, 2006
- ✓ Activate land-use update module







ANRC 2012 NPS Project Review Meeting, Sept. 27

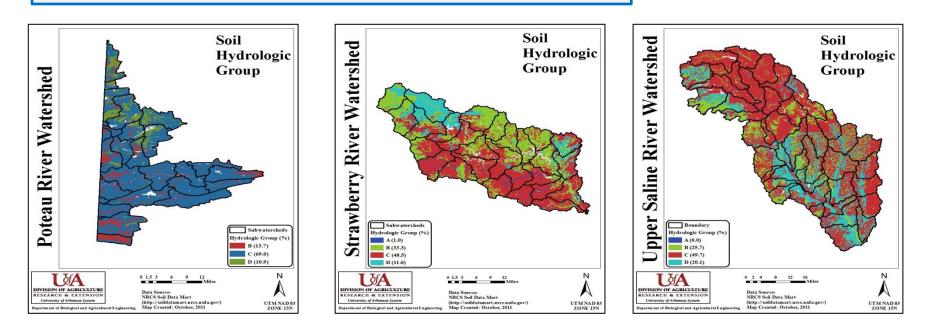


Soil:

- ✓ Download and clip SSURGO soil layer
- ✓ Update SWAT soil database

DIVISION OF AGRICULTURE


RESEARCH & EXTENSION University of Arkansas System



ANRC 2012 NPS Project Review Meeting, Sept. 27


Weather:


- Precipitation: Aggregate NEXRAD to daily scale for each subwatershed
- ✓ Temperature: daily data from gages



DIVISION OF AGRICULTURE

RESEARCH & EXTENSION University of Arkansas System





ANRC 2012 NPS Project Review Meeting, Sept. 27

User-defined subwatershed boundaries:

✓ Download certified 12-digit HUC boundaries and post-process to make it SWAT compatible

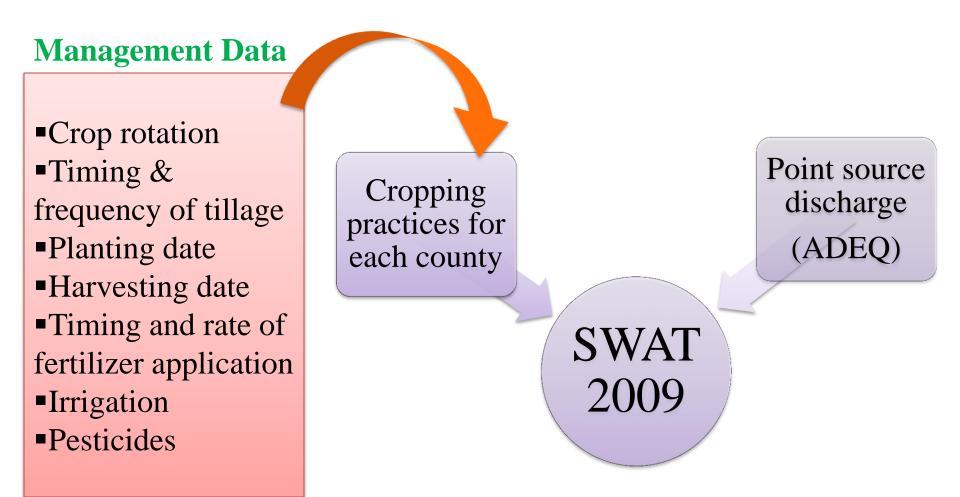
Streams:

✓ Download NHD data and post-process to make it compatible with user-defined subwatershed boundaries

ANRC 2012 NPS Project Review Meeting, Sept. 27



SWAT MODEL SETUP: TABULAR DATA



ANRC 2012 NPS Project Review Meeting, Sept. 27

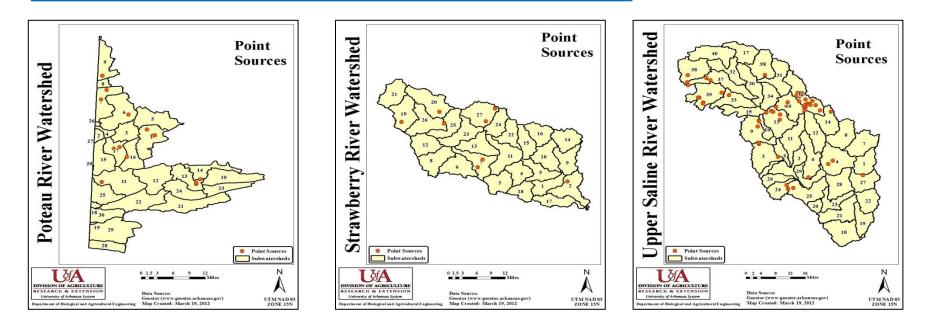


Point Sources:

DIVISION OF AGRICULTURE

RESEARCH & EXTENSION University of Arkansas System

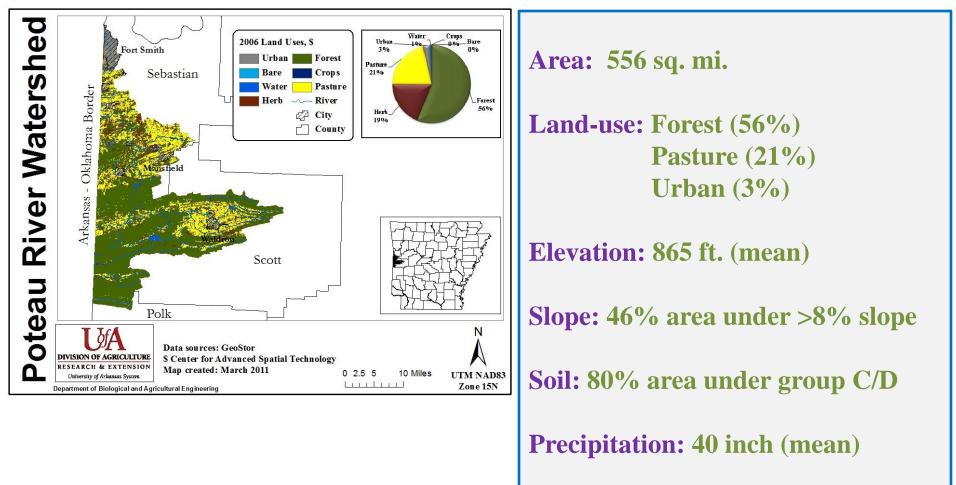
Process ADEQ data into SWAT compatible format



ANRC 2012 NPS Project Review Meeting, Sept. 27

WATERSHED PROFILE

Poteau River Watershed

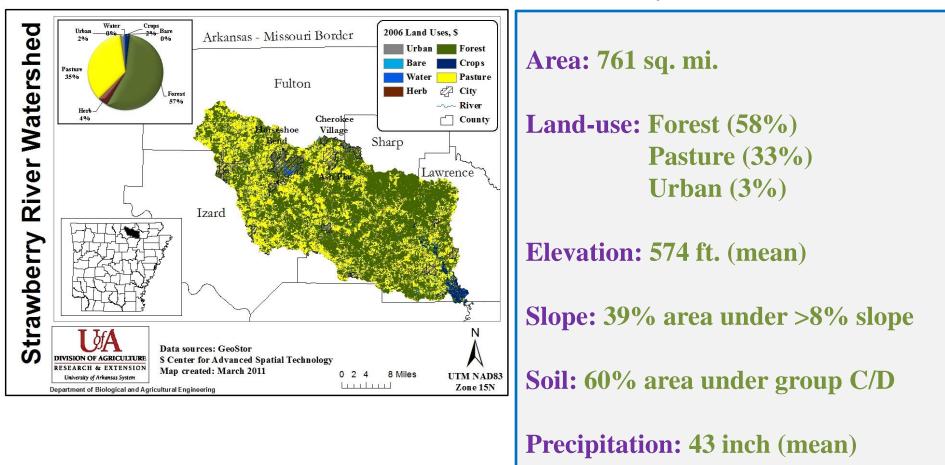


DIVISION OF AGRICULTURE

RESEARCH & EXTENSION University of Arkansas System ANRC 2012 NPS Project Review Meeting, Sept. 27

WATERSHED PROFILE

Strawberry River Watershed

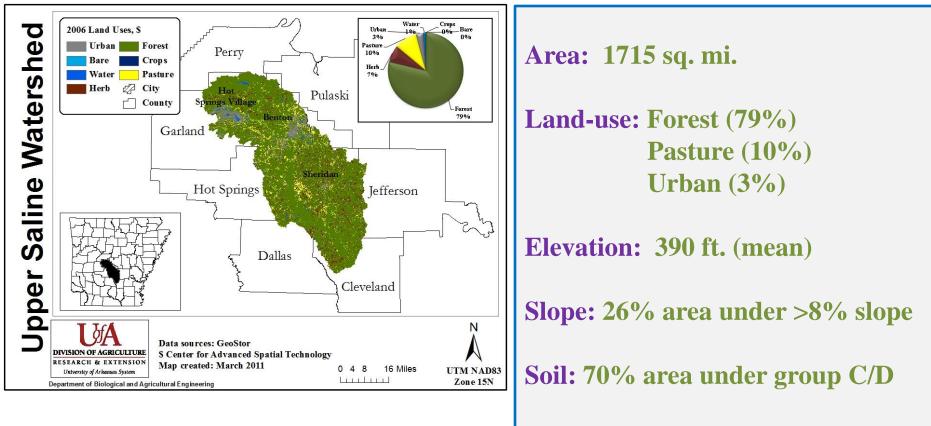


DIVISION OF AGRICULTURE

RESEARCH & EXTENSION University of Arkansas System ANRC 2012 NPS Project Review Meeting, Sept. 27

WATERSHED PROFILE

Upper Saline Watershed



Precipitation: 45 inch (mean)

ANRC 2012 NPS Project Review Meeting, Sept. 27



✓ Sensitivity analysis

- ✓ Check potential model problems using SWAT Check*
- ✓ Annual calibration
- ✓ Monthly calibration/validation
- ✓ Qualitative comparison with AWRC data (2011-2012)
- ✓ Uncertainty analysis
- ✓ Subwatershed prioritization

*White et al., 2012



ANRC 2012 NPS Project Review Meeting, Sept. 27

ACKNOWLEDGEMENTS



- ✓ Mike White, Jeff Arnold, Nancy Sammons, USDA-ARS
- ✓ Raghavan Srinivasan, Texas A&M University

ANRC 2012 NPS Project Review Meeting, Sept. 27

